PFLUGERVILLE FARMS PUD

Planned Unit Development

DEVELOPMENT STANDARDS

Table of Contents

A.	Ge	neral Requirements	2-9
	1.	Purpose and Intent	2
	2.	Development Plan	2,3
	3.	Parkland Dedication & Park Development Fee	.3,4
	4.	Architectural Design	4
	5.	Vehicular and Pedestrian and Circulation	4,5
	6.	Building and Unit Data	5,6
	7.	Building and Fire Code	6
	8.	Landscape Architecture	. 6,7
	9.	Consistency with Comprehensive Plan and Unified Development Code	7,8
	10.	. Subdivision and Phasing	9
	11.	. Shared Maintenance and Access	9
В.	Un	nified Development Code Calibrations	9-11
	1.	Subchapter 4, 4.2-Land Use) -11
	2.	Subchapter 4, 4.4 Corridor Districts-Development Regulations	11
	3.	Permitted Number of Units	11
	Ex	hibits:	
	Ex	hibit ASite	Plan
	Ex	hibit BTypical Building Eleva	ation
	Ex	hibit CTypical Drive Cross-Sect	tions
	Ex	hibit DSite Location 1	Map
	Ex	hibit EParkland Dedication Tabular	tions
	Ex	hibit FLand Survey and Field N	lotes
	Ex	hibit GLandscape	Plan
	Ex	hibit HArea Enlargem	ents
	Ex	hibit IWalkable	Plan

GENERAL REQUIREMENTS

1. Purpose and Intent

These Development Standards describe the Planned Unit Development requirements (the "PUD") for The Pflugerville Farms Development (PFD). This re-zoning allows for a roughly 40-acre parcel within CL4 zone to be developed into a two-phase multi-family development with a use restricted third phase at the western end provided as a sensitive transition between said multi-family and existing single-family to the west. See EXHBIT D and F for site location map and Survey respectively.

2. Development Plan

PFD will be a unique development, creating an urban walkable feel. It will consist of a multi-family development fronting the existing Pfluger Farm Lane, South of an existing multi-family development, and along a proposed urban private drive with a restricted use phase to the west creating a transition along the existing single-family development to the west. See EXHIBIT A depicting the site plan and EXHIBIT I showing walkable nearby areas. The community is designed to meet the market demand for a "walkable urban" type community, to include longer multi-family buildings in proximity to and fronting streets with parallel parking, meandering walkways, community amenities and walkway connections to a proposed parkland dedication area with a trail system which would connect to an existing trail and parkland to the north and allow for future connections to the south.

The proposed development is complimentary to the surrounding adjacent residential and commercial areas. PFD is adjacent and south of an existing apartment facility; east of an existing single- family development; north of a proposed multi-family development (Stone Hill); southwest of an existing commercial development, west of a proposed commercial development (Pfluger Haus). See Exhibit I for reference.

PFLUGERVILLE FARMS – PUD (50986-01)

The development plan incorporates the following goals:

- a. To create a walkable, community offering an urban type feel.
- b. To provide connections to existing dedicated parkland through proposed walkways and trail system within a large dedicated parkland
- c. To provide shared amenities throughout the three phases
- d. To provide a restricted transition use bordering the existing western single-family development that otherwise might not exist under the current CL4 (UDC)
- e. To match multi-family land use to the north

3. Parkland Dedication & Park Development Fee

Parkland dedication will be provided per EXHIBITS A and E. The entire 100-Year AE Flood Zone (FIRM) will be dedicated as parkland. Additionally, a strip of land along the north side of Phase Three will be dedicated in order to connect the proposed park area to the existing dedicated parkland to the north. Because only half of the parkland dedicated within the flood plain can be counted toward the parkland dedication requirements, per the UDC, there will be fees paid in lieu of the land if not dedicated. The fees paid will be similar to as indicated in EXHIBIT E but subject to changes depending on the use of Phase Three, and the final designs for all three phases.

A parkland development fee will also be required and is depicted in EXHIBIT E. The amount of the fee per the UDC and ultimate population increase, will be offset by the construction cost expended by the development to construct the trail system similar to what is shown in EXHIBIT G. The extent of the trail system constructed will be limited to the amount of the final parkland development fee as determined during the site development and platting stages.

The park dedication, park development fees/constructed amenities and fees in Lieu of shall occur during the development of Phase One of the project.

4. Architectural Design

The architectural design for Phase One and Two is an approachable street side connected urban concept. The development will include modern amenities. Featured outdoor areas with a large open courtyard, contemporary swimming pool, cabana and lounge area, plus a barbeque pit complete with entertainment area. The apartment properties are pet friendly and will include a dog park with benches and dog fountain. All building structures shall comply with and or exceed architectural requirements of the Unified Development Code (UDC), except the overall building length maximum of 200 feet requirement. Building Type 1A will be 300 feet in length. This allows the larger buildings to parallel the drive and creates connectivity with accessible convenient entries. Phase Three will comply with The City of Pflugerville Standards. See EXHIBIT A for conceptual site layout and EXHIBIT B for proposed elevations.

5. Vehicular and Pedestrian Circulation

Vehicular traffic can access the three phases via a private driveway. Phases One and Two will have the same private driveway access but will include two gated driveways directly from Pfluger Farm Lane. The main entrances to the multi-family phases provided from the private driveway will include a roundabout with architectural features complimenting the building architecture along with complimentary features.

Both Pfluger Farm Lane and the private driveway will contain sidewalks extending to Phase Three with connections to the trail system extending north and connection to existing dedicated parkland and extending south for future connections. The parkland non-roadside trail system within the dedicated parkland will be a ten-foot wide asphalt trail and be constructed during Phase One construction. See EXHIBIT G for depiction.

The driveway network connection to Pfluger Farm Lane is subject to City spacing requirements and not vested/established by the PUD.

Private drive and adjacent sidewalks will be extended through the floodplain during the

construction of Phase One. Roadway sidewalk locations may vary within the buffer shown in Exhibit C due to unforeseen conflicts with above ground utilities or other constraints.

Sidewalks will be provided throughout the development of Phase Three.

6. Building and Unit Data

Phase One and Two

The multi-family unit buildings proposed within Phase I & II will be three stories and have a maximum height of 50 feet to top of highest ridge line along roof. The three story multi-family buildings along Pfluger Farm Lane and shared private drive will be within 25 feet to 30 feet. Along building exteriors there will be accessible covered breezeway entries within every 125 feet of building length. Street side sidewalk access will be within 25 feet of building breezeway entrances. The patios along drives will have gated stooped entries where grade benefits for additional connectivity. Interior tuck under garages will have access from garage parking directly to breezeway corridor doors. Building façade horizontal articulation will rise at least 5 feet every 50 feet of building length and rise a minimum of 8 feet every 125 feet of building length. Roof vertical articulation at eaves will occur at least 5 feet within 50 feet of building length and minimum 8 feet every 125 feet of building length.

Material articulation will occur up and down along façade at least 5 feet along every 50 feet of building length. Exterior materials must be at least 80% earth toned with an optional 20% of accent colors for additional architectural feature. Primary materials for the multi-family buildings to be brick, stone and stucco with secondary accent materials to be fiber cement, metal and wood.

The buildings include unique floor plan layouts and mix of one, two and three-bedroom units. Each layout features an open design concept with expansive kitchen/ bar area,

adequate storage and natural open-air feel. Each unit will showcase large windows, clean finishes, sleek new appliances and large outdoor area patios overlooking the property. See EXHIBIT B for building elevation examples. Potential corner retail locations are depicted in Exhibit H.

Phase Three

Phase 3 could be a variety of uses as outlined in Section B.1 of this document. Phase 3 design will meet City requirements and will be provided to the City at the time of design for staff approval.

Phase Three will be designed in accordance with CL4 zone design requirements outlined in the City Unified Development Code, including but not limited to buffer yard requirements, height limitations, setbacks, architectural design, landscaping and lighting.

7. Building and Fire Code

Nothing provided herein shall exempt compliance with all applicable building and fire code requirements. A temporary City Fire Department approved turnaround will be required west of the proposed permanent round-a-bout, location to be determined during the design stage.

8. Landscape Architecture

The overall landscape will consist of primarily native Texas plant material to encourage water conservation. Those areas where standard turf grass normally would be planted, a drought tolerant Buffalo Grass or similar will be installed. To help enhance the urban feel of the project, eight-foot wide minimum sidewalks will be included along Pfluger Farm Lane and along the north and south sides of the proposed private road from Pfluger Farm Lane through the parkland dedicated land to Phase Three. The walkway will continue through the parkland up to the Phase III development. Parkways will incorporate street trees, spaced appropriately and meet City of Pflugerville codes. See EXHIBITS G and H

for details.

The main entry will help encourage the urban feel of the community with the inclusion of trees within grates. The introduction of street furniture, such as benches, trach receptacles, and decorative light fixtures will give the entry a plaza-like feel. The street furniture would possibly continue along the main street, expanding the urban walkable concept. Further tying the communities together will be periodic intervals of enhanced paving within the street created with stamped concrete or interlocking pavers.

Central to the project is the roundabout, a large island with rolled curb and raised planter. Signage will be included announcing the different residential properties within the community. As an icon to the development, a significant tree will be planted within the raised planter. If there is an on-site tree that can be relocated economically and has the aesthetic value of a focal tree, the Heritage Tree would become a historical reminder of the past.

Each individual community will be walkable with standard 4-foot wide sidewalks within the interior. Recreation areas will be provided with amenities ranging from pools, barbeques and dining areas, cabanas, as well as lounging and gathering spaces. Areas for socializing will also be incorporated with the inclusion of dog parks and open green spaces with benches. Private access from each development to the parkland will encourage exercise and provide an expanded landscape for the residents.

9. Consistency with Comprehensive Plan and Unified Development Code

The Pflugerville Farm Apartments are designed as a high quality, compact, walkable mixed-use community consistent with the goals and policies of the Comprehensive Plan and Unified Development Code (the "UDC") of the City of Pflugerville (The City). Development shall be approved in accordance with the City of Pflugerville Unified Development Code CL4 Zoning District regulations (unless otherwise referenced within

the UDC calibrations section of this document), the Engineering Design Manual, the Building and Fire Codes and all other applicable codes and ordinances unless otherwise stated within this ordinance. Where an unintentional conflict between this PUD and other regulations, codes or ordinances may occur, the PUD shall prevail.

As the development is implemented, adjustments may be needed to implement the vision of the development. The following shall serve as a guide to minor and major amendments:

Minor changes, revisions, and modification to these development standards and exhibits that do not substantially change the intent of the development may be approved administratively by the City Staff, if the City Staff determines in its sole and absolute discretion to be a minor change, revision, or modification. Examples of minor changes, revisions, or modifications may include but are not limited to: minor street/drive alignments, density decreases, utility location and easements, minor adjustments to parkland dedication, architectural standards establishing an enhanced architectural appearance not otherwise achievable under the specified code references (City Staff may defer to the Planning and Zoning Commission to consider the proposed architecture).

Density adjustments between Phase One and Two can be made under a minor modification as long as the overall density remains among the two phases remains consistent.

A major change and revision is any item the City Staff determines to be a major change or revision, and must be approved in accordance with the City's procedures for amendments to the PUD process. Examples of major changes may include reconfiguration of the proposed layout, increases in density, change in use, etc.

10. Subdivision and Phasing

The Project shall be developed in no more than three (3) phases. Phases One and Two will include the multi-family development. The private roadway, walkways and trail system will be constructed during Phase One of the development. Phase Three will consist of the restricted transitional development. Phases may be constructed out of numerical order, although as part of any initial phase, the property shall require development of the full extent of the private roadway through the parkland with all walkways, park dedication and trail system.

Parkland will be established as lots with the subdivision process and public access will be required to be provided to and across the lots via a public access and utility easement as shown on EXHIBIT A. The parkland lots will be conveyed as normal by deed per Subchapter 14 of the Pflugerville UDC. The easement will be depicted on the final plat or via separate instrument for purposes of identifying how long term maintenance will be assessed/established.

Nothing provided herein shall exempt compliance with minimum subdivision requirements

11. Shared Maintenance and Access

The private roadway and utilities will be contained within access and utility easements. Use and maintenance of the roadway and utilities will be shared among the three lot owners via property agreement/homeowner association.

B. UNIFIED DEVELOPMENT CODE CALIBRATIONS

Development uses shall comply with the Corridor District CL4 zoning category described in the City of Pflugerville Unified Development Code (the "UDC") as amended, or as otherwise referenced or described as follows:

1. Subchapter 4, 4.2-Land Use

Permitted Uses: Uses listed below have been modified from the CL4 District in order to ensure an appropriate transitional use is established between the proposed multifamily and existing single-family to the west. The allowable uses are the following:

Phase Three Development

- Assisted Living
- Condominium
- Skilled nursing/nursing home (convalescent)
- Park and Playground
- Personal Services
- Place of Worship

Phase Three restrictions:

- For the purposes of this planned development, a "condominium" means a dwelling unit with an arrangement under which a tenant in (i) attached single family dwelling units, or (ii) a complex of single family detached dwelling-style units all located on a lot or a separate building tract, holds the full title to a unit and has a joint ownership in the common grounds.
- Maximum height of two stories.
- Densities for condominiums are restricted to a maximum of 10 units per acre with no minimum density requirements.
- The condominium use shall adhere to the City of Pflugerville Unified Development Code design standards excepting the restrictions indicated in this section and that the minimum rear yard building setback will be 30 feet. Buffer yards shall not be required for a detached or two-unit attached condominium. All other allowable uses in Phase Three, as it pertains to improvements near the western boundary adjacent to the existing single family-residential, will require a 30-foot minimum setback and

PFLUGERVILLE FARMS - PUD (50986-01)

buffer yard.

• Vehicular access from the Property to the Highland Park neighborhood is prohibited.

Phase One and Two Developments

- Multi-Family
- Restaurant and Retail Sales and Services

Within each phase, restaurant and retail sales and services may be added as a use, should market conditions warrant and at the sole discretion of the owner.

2. Subchapter 4, 4.4 Corridor Districts-Development Regulations

Permitted Building Length: Multi-Family Building Length has been modified to 300 feet maximum for Building Type 1 A as depicted in EXHIBIT A.

- 3. Notwithstanding any regulations to the contrary in the UDC, the following number of units are permitted on the Property:
 - 473 multi-family units in Phases One and Two; and
 - assisted living, condominium, and/or skilled nursing/nursing home (convalescent) units in Phase Three per the Pflugerville UDC.



ARMS PUD

PFLUGERVIL

EXISTING ACCESS – DRIVE -10' BUILDING SETBACK **TEXAS**

PFLUGERVIL



BUILDING NUMBER BUILDING TYPE

PARKLAND DEDICATION

SITE DATA		
SITE ACRES		
PHASE ONE		15.09
PHASE TWO		14.28
PHASE THREE		10.99
TOTAL SITE ACRES		40.36
SITE UNITS		
PHASE ONE		
1 BED	(56%)	145
2 BED	(42%)	109
3 BED	(02%)	4
TOTAL		258
PHASE TWO		
1 BED	(63%)	136
2 BED	(35%)	75
3 BED	(02%)	4
TOTAL	(0270)	215
TOTAL		210
TOTAL SITE UNITS		473
SITE DENSITY		
PHASE ONE		17.10
PHASE TWO		15.06
111/102 1110		

PHASE ONE DATA	
PARKING TABULATION	
PARKING REQUIRED	
TOTAL PARKING	
1.5 PER 1 BED 1.5(145)	218
2 PER 2 BED 2(109)	
2.5 PER 3 BED 2.5(4)	10
+5% GUEST PARKING	22
TOTAL REQUIRED	468
GARAGES REQUIRED 1 PER 2 UNITS 50% TUCK UNDER (NO TANDEM SPACES PROVIDED OR COUNTED TOWARD TOTALS)	129 65
PARKING PROVIDED UNCOVERED SPACES TOTAL GARAGE GARAGE TUCK UNDER DETACHED GARAGE PARALLEL SPACES	334 129 75 54 16

TOTAL PARKING PROVIDED

PARKING RATIO

PHASE TWO DATA PARKING TABULATION

PARKING RATIO

ARKING REQUIRED	
TOTAL PARKING	
1.5 PER 1 BED	1.5(136)
2 PER 2 BED	2(75)
2.5 PER 3 BED	2.5(4)
+5% GUEST PARKIN	IG
TOTAL REQUIRED	
GARAGES REQUIRED	
1 PER 2 UNITS	
50% TUCK UN	IDER
(NO TANDEM SPACES PR	OVIDED
OR COUNTED TOWARD T	OTALS)
ARKING PROVIDED	
UNCOVERED SPACES	
TOTAL GARAGE	
CADACE THOUGHT	VED.

204 150 10 19 383 108 54

ARKING PROVIDED	
UNCOVERED SPACES	26
TOTAL GARAGE	10
GARAGE TUCK UNDER	7
DETACHED GARAGE	3
PARALLEL SPACES	1

385 1.79 TOTAL PARKING PROVIDED

PARKLAND DEDICATION – PHASE ONE -OUTSIDE FLOODPLAIN

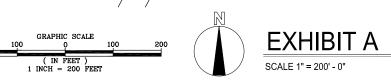
PARKLAND DEDICATION PHASE ONE -INSIDE FLOODPLAIN

-ACCESS EASEMENT

CL-4 PHASE THREE 10.99 ACRES GARAGE, TYP. REFER TO EXHIBIT G FOR PROPOSED PARKLAND TRAIL SYSTEM 0' REAR SETBACK ZONE A SPECIAL FLOOD HAZARD AREA — 15' BUILDING SETBACK EXIT ONLY GATE PARKLAND DEDICATION PHASE ONE -INSIDE FLOODPLAIN 1.5 ACRE APPROXIMATE DETENTION PHASE TWO 14.28 ACRES BUILDING 10' BUILDING SETBACK-NO PERIMETER FENCING IN FRONT OF BUILDINGS EXIT ONLY GATE –15' BUILDING

SITE PLAN REPRESENTS THE INTENT OF THE DEVELOPMENT AND IS SUBJECT TO MINOR CHANGES AS THE PROJECT MOVES THROUGH THE PLATTING AND DEVELOPMENT PROCESS

479



TRASH COMPACTOR

EXHIBIT A SITE PLAN Copyright © 2017



PFLUGERVILLE FARMS PUD PFLUGERVILLE, TEXAS

	ARCHITECTURAL COMPOSITION SHINGLES				
					9.1.
BRICK VENEER—	NATURAL STONE	BRICK WATER	STUCCO VENEER—	GARAGE DOOR	

MATERIAL PERCENTAGES TABLE PRIVATE DRIVE PUBLIC DRIVE INTERIOR DRIVE MATERIAL PERCENT BRICK NATURAL STONE 550 10% STUCCO 37% 2,023 37% 2,200 42% 1,188 FIBER CEMENT 10% 4% 537 10% 139 3,213 100% TOTALS 5,481 100% 5,182 100%

TYPICAL BUILDING ELEVATION - INTERIOR DRIVE

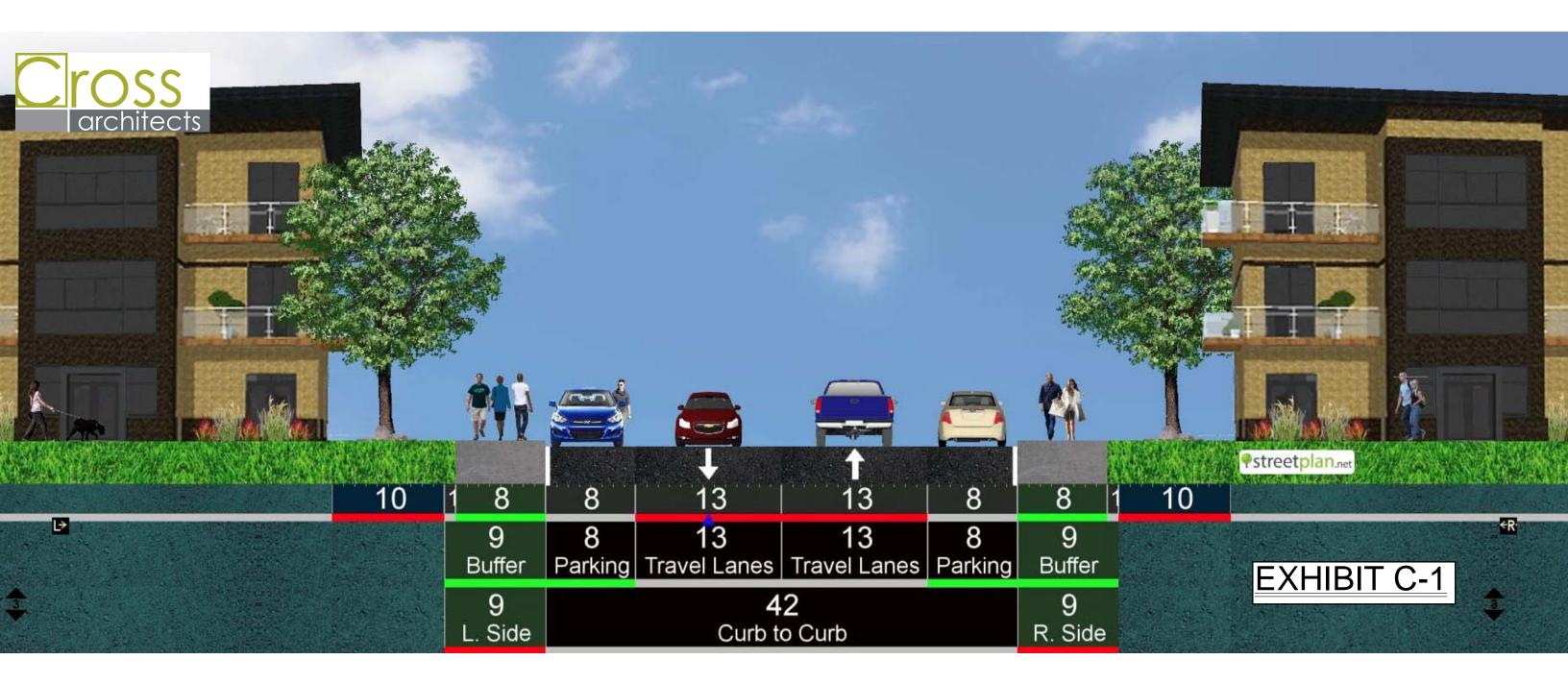


TYPICAL BUILDING ELEVATION - PUBLIC DRIVE



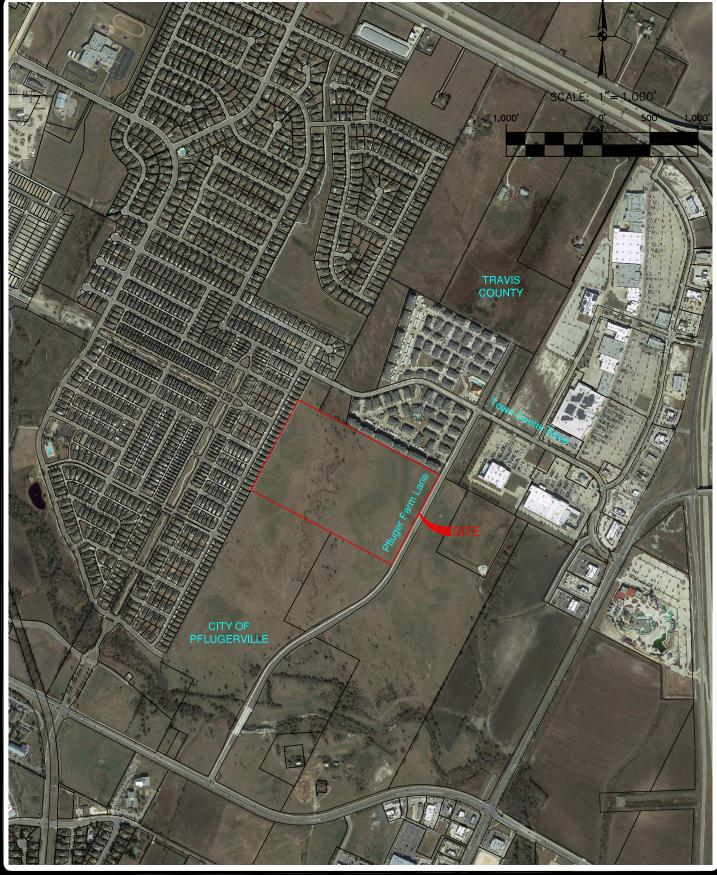
TYPICAL BUILDING ELEVATION - PRIVATE DRIVE

EXHIBIT B2
ELEVATIONS
Copyright © 2017









JOB NO. ______50986-01 ______
DATE ______NOV. _2018 ______
DESIGNER ________TDR ______
CHECKED _______ DRAWNKHT _______
SHEET _______ 1 Of _______

PFLUGERVILLE FARMS PUD PFLUGERVILLE, TEXAS LOCATION MAP

PAPE-DAWSON ENGINEERS

AUSTIN I SAN ANTONIO I HOUSTON I FORT WORTH I DALLAS 10801 N MORAC EXPY, BLDG 3, STE 200 I AUSTIN, TX 78759 I 512.454.8711

Pflugerville Farms PUD Parkland Dedication Summary

Land Req	uired						
	Required Ac./1000	Density - Persons/		Parkland Dedication	Proposed Floodplain Dedication	Proposed Dedication Outside Floodplain	
Phase	Residents	Unit	# Units	Req (Ac.)	(Ac.)	(Ac.)	Deficit (Ac.)
Phase 1	6.6	2	258	3.41	1.70	0.29	1.41
Phase 2	6.6	2	215	2.84	1.42	0	1.42
Phase 3	6.6	3	50	0.99	0.50	0.49	0.00
				7.23	3.62	0.78	

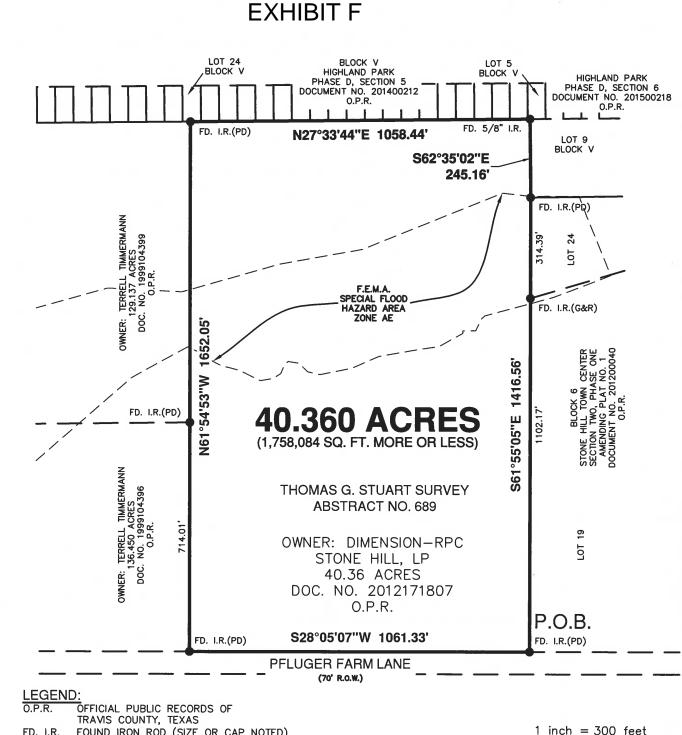
Fee in Lieu o	of Acreage D	edicatio	n
Phase	Deficit (Ac.)	Rate/Ac.	Fee
Phase 1	1.41	\$43,560	\$61,419.60
Phase 2	1.42	\$43,560	\$61,855.20

Parkland D	evelopment	Fee	
		Rate	
Phase	# Units	\$/Units	Fee
Phase 1	258	\$496	\$127,968
Phase 2	215	\$496	\$106,640
Phase 3	50	745	\$37,250
Note: Fees abo	ove can be redu	ced by the a	amount of the agreed upon park ammenities constructed

Notes:

^{*}Phase Three Parkland dedication above assumes a proposed condominium development. Dedication will be dependent upon use and density

^{*}Parkland dedication data represents the intent of the development and is subject to changes as the project moves through the platting and development process





JOB No.:

50986-01



FIELD NOTES FOR

A 40.360 ACRE TRACT OF LAND, SITUATED IN THE THOMAS G. STUART SURVEY, ABSTRACT NO. 689, TRAVIS COUNTY, TEXAS, BEING ALL OF A CALLED 40.360 ACRE TRACT OF LAND IN DEED TO DIMENSION-RPC STONE HILL, LP, RECORDED IN DOCUMENT NO. 2012171807 OF THE OFFICIAL PUBLIC RECORDS OF TRAVIS COUNTY, TEXAS. SAID 40.360 ACRE TRACT BEING MORE FULLY DESCRIBED AS FOLLOWS, WITH BEARINGS BASED ON THE NORTH AMERICAN DATUM OF 1983 (CORS 1996), FROM THE TEXAS COORDINATE SYSTEM ESTABLISHED FOR THE CENTRAL ZONE:

BEGINNING a ½" iron rod with cap stamped "Pape-Dawson" found on a point in the westerly right-of-way line of Pfluger Farm Lane (70' right-of-way width), said point being the southeast corner of Lot 19, Block 6, Stone Hill Town Center, Section Two, Phase One, Amending Plat No. 1, a subdivision according to the plat recorded in Document No, 201200040 of said Official Public Records, same being the northeast corner of said 40.360-acre tract, for the northeast corner and **POINT OF BEGINNING** hereof;

THENCE with the westerly right-of-way line of said Pfluger Farm Lane, same being the easterly boundary line of said 40.360-acre tract, S 28°05'07" W for a distance of 1061.33 feet to a ½" iron rod with cap stamped "Pape-Dawson" found on a point being the northeast corner of a Remnant Portion of a called 136.450-acre tract of land in deed to Terrell Timmermann, recorded in Document No. 1999104396 of said Official Public Records, same being the southeast corner of said 31.090-acre tract, also being the southeast corner of said 40.36-acre tract, for the southeast corner hereof;

THENCE departing the westerly right-of-way line of said Pfluger Farm Lane, with, in part the northerly boundary line of the Remnant Portion of said 136.450-acre tract and, in part, the northerly boundary line of a Remnant Portion of a called 129.137-acre tract of land in deed to Terrell Timmermann, recorded in Document No. 1999104399 of said Official Public Records, same being the southerly boundary line of said 40.360-acre tract, N 61°54'53" W for a distance of 1652.05 feet to a ½" iron rod with cap stamped "Pape-Dawson" found on a point in the southerly boundary line of Lot 24, Block V, Highland Park, Phase D, Section 5, a subdivision according to the plat recorded in Document No. 201400212 of the Official Public Records of Travis County, Texas, said point being the southwest corner of said 40.36-acre tract, for the southwest corner hereof;

THENCE departing the northerly boundary line of said Remnant Portion of a 129.137 acre tract, with the southerly boundary line of said Highland Park, Phase D, Section 5, with the southerly boundary line of a called Highland Park, Phase D, Section 6, a subdivision according to the plat

recorded in Document No. 201500218 of the Official Public Records of Travis County, Texas, N 27°33'44" E for a distance of 1058.44 feet to a 5/8" iron rod found on a point in the southerly boundary line of Lot 5, Block V, of said Highland Park Phase D, Section 6, same being the southwest corner of Lot 9, Block V, of said Highland Park Phase D, Section 6, said point being the northwest corner of said 40.36-acre tract, for the northwest corner hereof;

THENCE departing the southerly boundary line of said Lot 5, with the southerly boundary line of said Lot 9, same being the northerly boundary line of said 40.360-acre tract, S 62°35'02" E for a distance of 245.16 feet to a ½" iron rod with cap stamped "Pape-Dawson" found on a point being the southeast corner of said Lot 9, same being the southwest corner of Lot 24 of the aforementioned Stone Hill Town Center, Section Two, Phase One, Amending Plat No. 1, for an angle point hereof;

THENCE with, in part, the southerly boundary line of said Lot 24 and, in part, the southerly boundary line of the aforementioned Lot 19, same being the northerly boundary line of said 40.36-acre tract, S 61°55'05" E for a distance of 1416.56 feet to the POINT OF BEGINNING and containing 40.360 acres of land in the City of Pflugerville, Travis County, Texas. Said tract being described in accordance with an exhibit prepared by Pape Dawson Engineers, Inc.

PREPARED BY: Pape-Dawson Engineers, Inc.

DATE:

August 30, 2018

JOB No.:

50986-01

DOC.ID.:

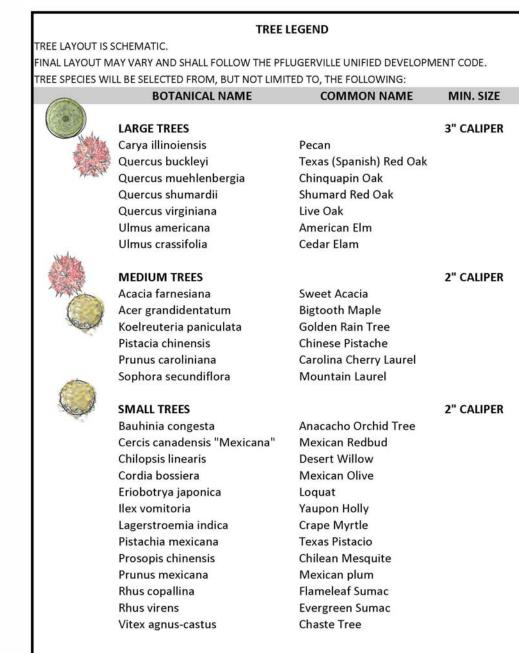
H:\survey\CIVIL\50986-01\Word\EX50986-01 40.360 acre tract.docx

TBPE Firm Registration #470

TBPLS Firm Registration #100288-01



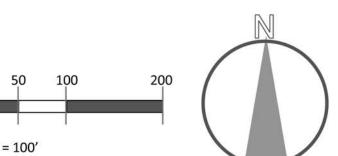




SHRUB LEGEND JB PLANTING SHALL FOLLOW THE PFLUGERVILLE UNIFIED DEVELOPMENT CODE.			
SPECIES WILL BE SELECTED FROM, BUT NOT LIMITED TO, THE FOLLOWING:			
BOTANICAL NAME	COMMON NAME		
PERENNIALS			
Abronia ameliae	Heart's delight		
Alophia drummondii	Herbertia		
Anthericum chandleri	Lila De Los Llanos		
Aquilegia canadensis	Wild Red Columbine		
Aquilegia spp.	Yellow Columbine		
Aster spp	Wild Blue Aster		
Berlandiera lyrata	Chocolate Daisy		
Castilleja purpurea	Purple Paintbrush		
Coreopsis lanceolata	Lanceleaf Coreopsis		
Delphinium carolinianum	Blue Larkspur		
Salvia farinacea	Mealy Blue Sage		
Sisyrinchium spp.	Blue-Eyed Grass		
SHRUBS			
Artemisia filifolia	Sand Sagebrush		
Berberis swaseyi	Texas Barberry		
Bouvardia ternifolia	Scarlet Bouvardia		
Buddleja marrubiifolia	Butterfly Bush		
Callicarpa americana	American Beautyberry		
Chrysactinia mexicana	Damianita		
Chysothamnus nauseosus	Rabbitbrush		
Leucophyllum candidum	Violet Silverleaf		
Leucophyllum frutescens	Texas Sage		
Malpighia glabra	Barbados Cherry		
Myrica pusilla	Dwarf Wax Myrtle		
Nolina Texana	Sacahuista		
Philadelphus texensis	Texas Mock Orange		
Rosa foliolosa	Carolina Rose		
Salvia greggi	Autumn sage		
Salvia regla	Mountain Sage		
Tecoma stans ""Angustata"	Yellow Bells		
Viburnum acerifolium	Mapleleaf Viburnum		
Viguiera stenoloba	Skeleton-Leaf Goldeneye		
GROUNDCOVER			
Acacia angustissima	Fern Acacia		
Adiantum capillus-veneris	Maidenhair Fern		
Asplenium platyneuron	Ebony Spleenwort		
Calyptocarpus vialis	Horseherb		
Dalea greggii	Gregg Dalea		
Marsilea macropoda	Water Clover		
Mitchella repens	Partridgeberry		
Oenothera speciosa	Pink Evening Primrose		
Polystichum acrostichoides	Christmas Fern		
Verbena canadensis	Sweet William		
Viola walteri	Walter's Violet		
GRASSES			
Buchloe dactyloides	Comanche Buffalo Grass		
Erianthus giganteus	Sugarcane Plume Grass		
Muhlaphargia capillaria	Gulf Muhly		

Muhlenbergia capillaris

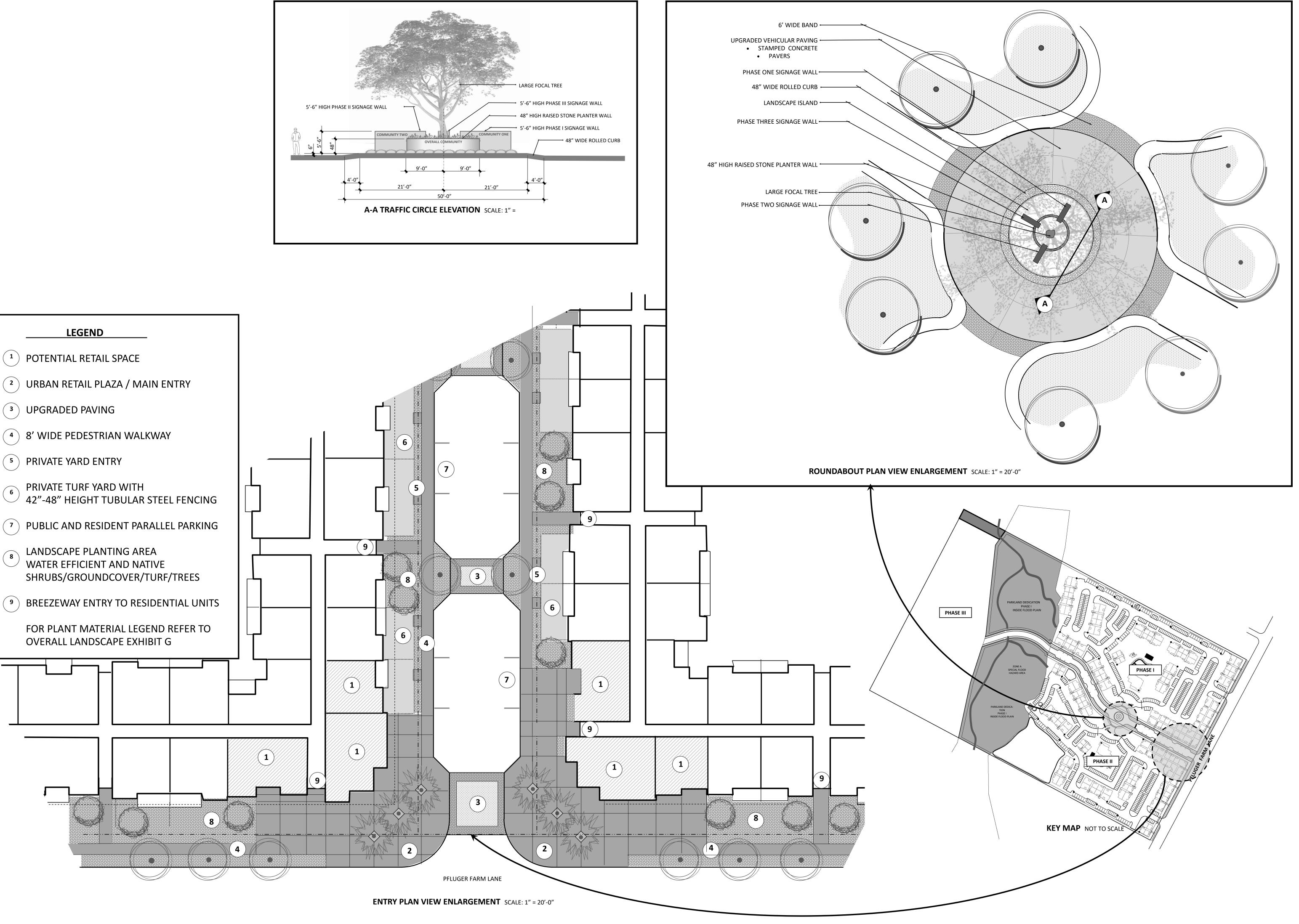
Schizachyrium scoparium



Gulf Muhly Little Bluestem

EXHIBIT G
LANDSCAPE
PLAN

landscape architects



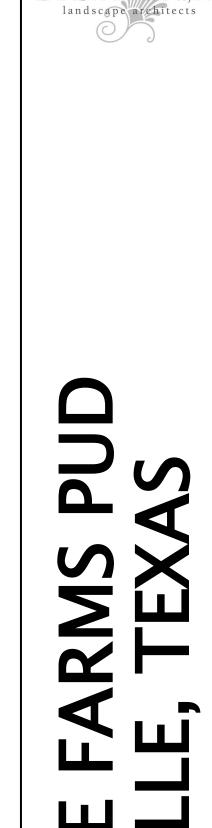


EXHIBIT H

AREA
ENLARGEMENTS

P



PFLUGERVILLE FARMS PUD PFLUGERVILLE, TEXAS

EXHIBIT I WALKABLE PLAN